

Major Road:	FELTHAM RD
Minor Road:	LARCHWOOD DR
Municipality:	District of Saanich
File Name:	Feltham Rd and Larchwood Dr - March 2024
Location #:	TIN000470
Count ID:	2024014
Date:	March 7, 2024
Day-of-week:	Thursday

Intersection Type:	3-leg
Signalized:	Yes
Weather:	Partly Sunny, 6°

Vehicle Classification: Car, Trucks, Pedestrian, Bikes

Time of Day	Start	End	Duration
AM	7:30	9:30	2:00
MD	-	-	-
PM	14:00	18:00	4:00
Total	7:30	18:00	6:00

Notes

Comments

Thu Mar 7, 2024 Full Length (7:30 AM-9:30 AM, 2 PM-6 PM) All Classes (Motorcycles, Lights, Single-Unit Trucks, Articulated Trucks, Buses, Pedestrians, Bicycles on Road, Bicycles on Crosswalk) All Movements ID: 1165152, Location: 48.476008, -123.327561, Site Code: TIN000470



**McElhanney** 

Provided by: McElhanney Kamloops 970 McMaster Way, 310, Kamloops, BC, V2C 6K2, CA

Leg		ham Ro											Larchwo						Multi-U				
Direction	-	tbound				- 1.	Westbo					- 11	Northbo					- 1.	Southb				
Time	L	T		U	App		L	T		U	Арр	Ped*	L	T	R	U	Арр	Ped*	L	TRU	Арр		Int
2024-03-07 7:30AM	0	33	8	0	41	0	5	104	0	0	109	5	5	0	1	0	6	0	0	2 0 0	2	2	158
7:45AM	0	50	4	0	54	0	3	109	0	0	112	8	7	0	3	0	10	3	0	1 0 0	1	1	177
Hourly Total	0	83	12	0	95	0	8	213	0	0	221	13	12	0	4	0	16	3	0	3 0 0	3	3	335
8:00AM	0	77	22	0	99	0		130	0	0	135 132	17	11	0	2	0	7	7	0	5 0 0	5	15	246 331
8:15AM	0	113	43	0	156	-	13	119	0	-		26	11	1	19	0		6	1	<u>    11   0   0</u>	12	15	
8:30AM 8:45AM	0	84 63	14	0	98 67	0	11 13	153 131	0	0	164 144	31 20	24 7	0	26	0	50 8	11	0	5 0 0	5	10 9	317 223
Hourly Total	0	337	83	0	420	0	42	533	0	0	575	94	47	1	48	0	96	25	1	25 0 0	26	41	1117
9:00AM	0	53	11	0	420 64	0	42	77	0	0	85	8	47	0	40	0	12	23	0	23 0 0	20	41 5	163
9:15AM	0	56	11	0	67	0	2	78	0	0	80	16	4	0	3	0	7	4	0	2 0 0	2	9	105
Hourly Total	0	109	22	0	131	0		155	0	0		24		0	7	0		6	0	4 0 0	4	14	319
2:00PM	0	70	6	0	76	0	10 4	72	0	0	165 76	7	12 6	0	5	0	19 11	6	0	1 0 0	4	6	164
2:15PM	0	101	11	0	112	0		55	0	0	59	10	4	0	7	0	11	3	0	2 0 0	2	6	184
2:30PM	0	62	5	0	67	0	3	71	0	0	74	7	5	0	6	0	11	1	0	1 0 0	1	4	153
2:45PM	0	89	17	0	106	0	23	108	0	0	131	8	7	0	5	0	11	5	0	2 0 0	2	6	251
Hourly Total	0	322	39	0	361	0	34	306	0	0	340	32	22	0	23	0	45	15	0	6 0 0	6	22	752
3:00PM	0	99	19	0	118	0	7	105	0	0	112	34	22	0	8	0	37	5	0	2 0 0	2	18	269
3:15PM	0	103	8	0	110	0	8	86	0	0	94	23	13	0	8	1	22	3	0	0 0 0	0	10	205
3:30PM	0	105	6	0	111	0	9	90	0	0		17	12	0	7	1	20	11	0	1 0 0	1	6	231
3:45PM	0	105	15	0	120	0	8	76	0	0	84	20	6	0	9	0	15	2	0	1 0 0	1	9	220
Hourly Total	0	412	48	0	460	0	32	357	0	0	389	94	60	0	32	2	94	21	0	4 0 0	4	47	947
4:00PM	0	110	11	0	121	0	5	101	0	0	106	22	11	0	5	0	16	8	0	0 0 0		-+7	243
4:15PM	0	110	11	0	121	0	5	98	0	0	100	18	9	1	4	0	10	5	0	1 0 0	1	4	245
4:30PM	0	133	9	0	142	0	6	116	0	0	105	9	12	0	5	0	17	0	0	1 0 0	1	1	247
4:45PM	0	116	14	0	130	0	9	131	0	0	140	23	14	0	4	0	18	3	0	2 0 0	2	6	290
Hourly Total	0	476	46	0	522	0	25	446	0	0	471	72	46	1	18	0	65	16	0	4 0 0	4	19	1062
5:00PM	0	125	8	0	133	0	7	94	0	0	101	22	12	0	4	0	16	6	0	3 0 0	3	7	253
5:15PM	0	109	12	0	121	0	6	107	0	0	113	17	8	0	4	0	12	5	0	4 0 0	4	13	250
5:30PM	0	103	7	0	111	0	9	81	0	0	90	19	8	0	4	0	12	6	0			2	213
5:45PM	0	101	19	0	120	0	7	106	0	0	113	19	5	0	3	0	8	4	0	4 0 0	4	- 1	245
Hourly Total	0	439	46	0	485	0	29	388	0	0	417	77	33	0	15	0	48	21	0	11 0 0	11	23	961
Total	0		296	0	2474	0	180	2398	0	0	2578	406	232	2	147	2	383	107	1	57 0 0	58	169	5493
% Approach	-	88.0%			24/4	0		)3.0%			23/0	400	60.6%		38.4%		- 505	107		98.3% 0% 0%	- 50	105	3433
% Total	-		5.4%		-			13.7%			-		4.2%	0.570	2.7%	0.5%	7.0%				1.1%		
Motorcycles	-	6	0	0/0-	6		1	4	0	0	<del>10.570</del> 5		4.270	0/0	0	0/0	0		0/0	0 0 0	0		11
% Motorcycles			0%		0.2%	-	0.6%	0.2%			0.2%		0%	0%	0%	0%	0%		0%	0% 0% 0%	0%		0.2%
Lights	0 /0	2103	272	0/0	2375	-	173	2323	0	0	2496	_	228	1	143	2	374	_	1	1 0 0	2	_	5247
% Lights	_					-	96.1%					-	98.3% 5					-		1.8% 0% 0%		-	95.5%
Single-Unit Trucks	0	19	3		22	-	1	23	0	0	24	-	0	0	0	0	0	-	0	0 0 0	0	-	46
% Single-Unit Trucks						-		1.0%				-	0%	0%	0%	0%	0%	-	0%	0% 0% 0%	0%	-	0.8%
Articulated Trucks	0 /0	2	0	0	2	-	0.070		0		0.570	-	0	0	0	0	0	-	0	0 0 0	0	-	2
% Articulated Trucks	-				0.1%	-	0%	0%			0%	-	0%	0%	0%	0%	0%	-	0%	0% 0% 0%	0%	-	0%
Buses	0/0	24		0	25	-	1		0		31	-	0	0	1	0	1	-	0	2 0 0	2	-	59
% Buses	-					-		1.3%				-	0%		0.7%		0.3%	-		3.5% 0% 0%		-	1.1%
Bicycles on Road		24	20		44	-	4	18	0		22	-	4	1	3	0	8	-	0	54 0 0	54	-	128
% Bicycles on Road						-	2.2%	0.8%				-	1.7% 5		2.0%		2.1%	-		94.7% 0% 0%		-	2.3%
Pedestrians	-	-	-	-	-	0	-	-	-	-	-	300	-	-	-	-	-	106	-		-	105	
% Pedestrians	-	-	-	-	-	-	-	-	-	-	- '	73.9%	-	-	-	-	- 1	99.1%	-		- (	52.1%	-
Bicycles on Crosswalk	-	-	-	-	-	0	-	-	-	-	-	106	-	-	-	-	-	1	-		-	64	
% Bicycles on Crosswalk	-	-	-	-	-	-	-	-	-	-	- 1	26.1%	-	-	-	-	-	0.9%	-		- 3	37.9%	-
							!																

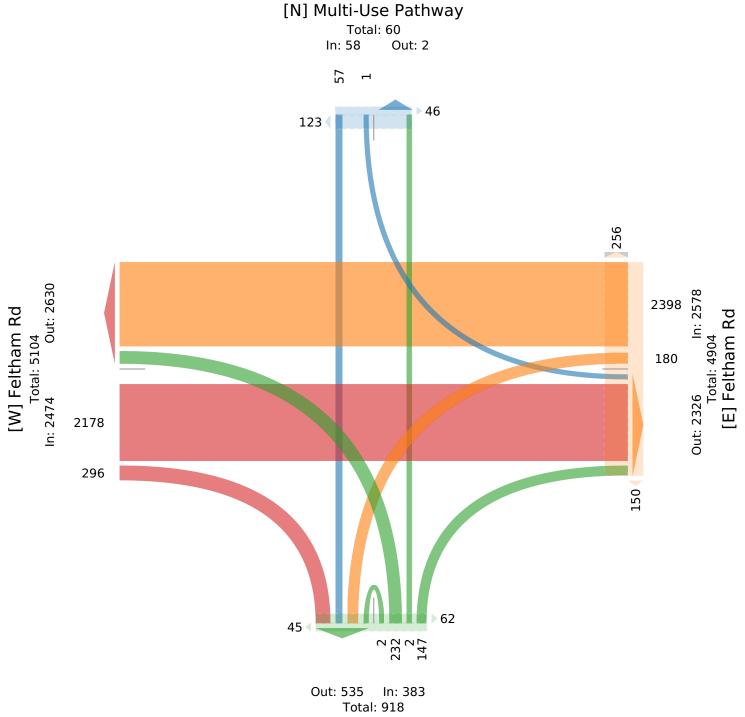
\*Pedestrians and Bicycles on Crosswalk. L: Left, R: Right, T: Thru, U: U-Turn

Thu Mar 7, 2024 Full Length (7:30 AM-9:30 AM, 2 PM-6 PM) All Classes (Motorcycles, Lights, Single-Unit Trucks, Articulated Trucks, Buses, Pedestrians, Bicycles on Road, Bicycles on Crosswalk) All Movements ID: 1165152, Location: 48.476008, -123.327561, Site Code: TIN000470





Provided by: McElhanney Kamloops 970 McMaster Way, 310, Kamloops, BC, V2C 6K2, CA



[S] Larchwood Dr

Thu Mar 7, 2024

AM Peak (8 AM - 9 AM) - Overall Peak Hour All Classes (Motorcycles, Lights, Single-Unit Trucks, Articulated Trucks, Buses, Pedestrians, Bicycles on Road, Bicycles on Crosswalk) All Movements ID: 1165152, Location: 48.476008, -123.327561, Site Code: TIN000470

- /	



Provided by: McElhanney Kamloops 970 McMaster Way, 310, Kamloops, BC, V2C 6K2, CA

Leg	Felt	ham Ro	1				Felthan	n Rd					Larchw	rood Di	r				Multi-	Use Pat	hway	,			
Direction	East	bound					Westbo	ound					Northb	ound					Southt	oound					
Time	L	Т	R	U	Арр	Ped*	L	Т	R	U	Арр	Ped*	L	Т	R	U	Арр	Ped*	L	Т	R	U	Арр	Ped*	Int
2024-03-07 8:00AM	0	77	22	0	99	0	5	130	0	0	135	17	5	0	2	0	7	7	0	5	0	0	5	7	246
8:15AM	0	113	43	0	156	0	13	119	0	0	132	26	11	1	19	0	31	6	1	11	0	0	12	15	331
8:30AM	0	84	14	0	98	0	11	153	0	0	164	31	24	0	26	0	50	11	0	5	0	0	5	10	317
8:45AM	0	63	4	0	67	0	13	131	0	0	144	20	7	0	1	0	8	1	0	4	0	0	4	9	223
Total	0	337	83	0	420	0	42	533	0	0	575	94	47	1	48	0	96	25	1	25	0	0	26	41	1117
% Approach	0%	80.2%	19.8%	0%	-	-	7.3%	92.7%	0%	0%	-	-	49.0%	1.0% 5	50.0% (	0%	-	-	3.8%	96.2%	0 %0	%	-	-	-
% Total	0%	30.2%	7.4%	0%	37.6%	-	3.8%	47.7%	0%	0% !	51.5%	-	4.2%	0.1%	4.3% (	0%	8.6%	-	0.1%	2.2%	0 %0	% 2	2.3%	-	-
PHF	-	0.739	0.482	-	0.669	-	0.788	0.866	-	-	0.870	-	0.490	0.250	0.462	-	0.480	-	0.250	0.250	-	- 0	).375	-	0.856
Motorcycles	0	1	0	0	1	-	0	1	0	0	1	-	0	0	0	0	0	-	0	0	0	0	0	-	2
% Motorcycles	0%	0.3%	0%	0%	0.2%	-	0%	0.2%	0%	0%	0.2%	-	0%	0%	0% (	0%	0%	-	0%	0%	0% 0	%	0%	-	0.2%
Lights	0	322	81	0	403	-	41	518	0	0	559	-	47	1	47	0	95	-	1	0	0	0	1	-	1058
% Lights	0%	95.5%	97.6%	0%	96.0%	-	97.6%	97.2%	0%	0% 9	97.2%	-	100%	100% 9	97.9% (	0% 9	99.0%	-	100%	0%	0 %0	% 3	3.8%	-	94.7%
Single-Unit Trucks	0	5	0	0	5	-	0	4	0	0	4	-	0	0	0	0	0	-	0	0	0	0	0	-	9
% Single-Unit Trucks	0%	1.5%	0%	0%	1.2%	-	0%	0.8%	0%	0%	0.7%	-	0%	0%	0% (	0%	0%	-	0%	0%	0 %0	%	0%	-	0.8%
Articulated Trucks	0	1	0	0	1	-	0	0	0	0	0	-	0	0	0	0	0	-	0	0	0	0	0	-	1
% Articulated Trucks	0%	0.3%	0%	0%	0.2%	-	0%	0%	0%	0%	0%	-	0%	0%	0% (	0%	0%	-	0%	0%	0 %0	%	0%	-	0.1%
Buses	0	5	0	0	5	-	0	7	0	0	7	-	0	0	1	0	1	-	0	2	0	0	2	-	15
% Buses	0%	1.5%	0%	0%	1.2%	-	0%	1.3%	0%	0%	1.2%	-	0%	0%	2.1%	0%	1.0%	-	0%	8.0%	0 %0	% 7	7.7%	-	1.3%
Bicycles on Road	0	3	2	0	5	-	1	3	0	0	4	-	0	0	0	0	0	-	0	23	0	0	23	-	32
% Bicycles on Road	0%	0.9%	2.4%	0%	1.2%	-	2.4%	0.6%	0%	0%	0.7%	-	0%	0%	0% (	0%	0%	-	0%	92.0%	0 %0	% 88	8.5%	-	2.9%
Pedestrians	-	-	-	-	-	0	-	-	-	-	-	76	-	-	-	-	-	24	-	-	-	-	-	19	
% Pedestrians	-	-	-	-	-	-	-	-	-	-		80.9%	-	-	-	-	-	96.0%	-	-	-	-	- 4	6.3%	-
Bicycles on Crosswalk	-	-	-	-	-	0	-	-	-	-	-	18	-	-	-	-	-	1	-	-	-	-	-	22	
% Bicycles on Crosswalk	-	-	-	-	-	-	-	-	-	-	-	19.1%	-	-	-	-	-	4.0%	-	-	-	-	- 5	3.7%	-

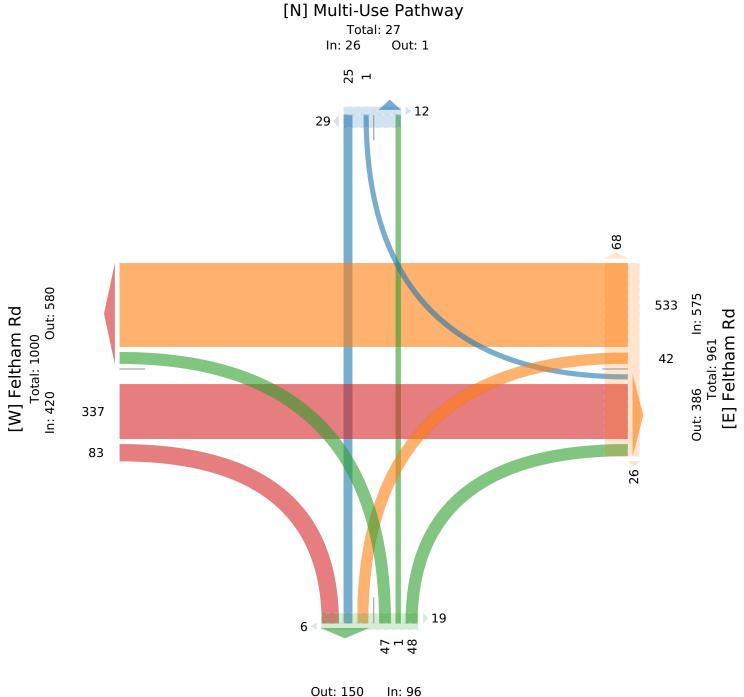
\*Pedestrians and Bicycles on Crosswalk. L: Left, R: Right, T: Thru, U: U-Turn

Thu Mar 7, 2024 AM Peak (8 AM - 9 AM) - Overall Peak Hour All Classes (Motorcycles, Lights, Single-Unit Trucks, Articulated Trucks, Buses, Pedestrians, Bicycles on Road, Bicycles on Crosswalk) All Movements ID: 1165152, Location: 48.476008, -123.327561, Site Code: TIN000470





Provided by: McElhanney Kamloops 970 McMaster Way, 310, Kamloops, BC, V2C 6K2, CA



Out: 150 In: 96 Total: 246 [S] Larchwood Dr

Thu Mar 7, 2024 PM Peak (4:15 PM - 5:15 PM) All Classes (Motorcycles, Lights, Single-Unit Trucks, Articulated Trucks, Buses, Pedestrians, Bicycles on Road, Bicycles on Crosswalk) All Movements ID: 1165152, Location: 48.476008, -123.327561, Site Code: TIN000470



McElhanney

Provided by: McElhanney Kamloops 970 McMaster Way, 310, Kamloops, BC, V2C 6K2, CA

Leg		nam Ro	l				Feltham						Larchw		r					lti-Use I		way			
Direction	East	bound					Westbo	und					Northb	ound					Sou	thbound	1				
Time	L	Т	R	U	App	Ped*	L	Т	R	U	Арр	Ped*	L	Т	R	U	Арр	Ped*	L	Т	R	U	Арр	Ped*	Int
2024-03-07 4:15PM	0	117	12	0	129	0	5	98	0	0	103	18	9	1	4	0	14	5	0	1	0	0	1	4	247
4:30PM	0	133	9	0	142	0	6	116	0	0	122	9	12	0	5	0	17	0	0	1	0	0	1	1	282
4:45PM	0	116	14	0	130	0	9	131	0	0	140	23	14	0	4	0	18	3	0	2	0	0	2	6	290
5:00PM	0	125	8	0	133	0	7	94	0	0	101	22	12	0	4	0	16	6	0	3	0	0	3	7	253
Total	0	491	43	0	534	0	27	439	0	0	466	72	47	1	17	0	65	14	0	7	0	0	7	18	1072
% Approach	0% 9	91.9%	8.1%	0%	-	-	5.8% 9	94.2%	0% (	)%	-	-	72.3%	1.5%	26.2%	0%	-	-	0%	100%	)%(	0%	-	-	-
% Total	0% 4	45.8%	4.0%	0%4	49.8%	-	2.5% 4	41.0%	0% (	)% 4	43.5%	-	4.4%	0.1%	1.6%	0%	6.1%	-	0%	0.7%	)%(	0%	0.7%	-	-
PHF	-	0.911	0.769	-	0.937	-	0.750	0.837	-	-	0.831	-	0.865	-	0.800	-	0.897	-	-	0.250	-	-	0.250	-	0.930
Motorcycles	0	1	0	0	1	-	1	1	0	0	2	-	0	0	0	0	0	-	0	0	0	0	0	-	3
% Motorcycles	0%	0.2%	0%	0%	0.2%	-	3.7%	0.2%	0% (	)%	0.4%	-	0%	0%	0%	0%	0%	-	0%	0%	)%(	0%	0%	-	0.3%
Lights	0	476	40	0	516	-	26	427	0	0	453	-	45	0	16	0	61	-	0	1	0	0	1	-	1031
% Lights	0% 9	96.9%	93.0%	0% 9	96.6%	-	96.3% 9	97.3%	0% (	)% 9	97.2%	-	95.7%	0%	94.1%	0% 9	93.8%	-	0%	14.3%	)%(	0% :	14.3%	-	96.2%
Single-Unit Trucks	0	1	0	0	1	-	0	3	0	0	3	-	0	0	0	0	0	-	0	0	0	0	0	-	4
% Single-Unit Trucks	0%	0.2%	0%	0%	0.2%	-	0%	0.7%	0% (	)%	0.6%	-	0%	0%	0%	0%	0%	-	0%	0%	)%(	0%	0%	-	0.4%
Articulated Trucks	0	0	0	0	0	-	0	0	0	0	0	-	0	0	0	0	0	-	0	0	0	0	0	-	0
% Articulated Trucks	0%	0%	0%	0%	0%	-	0%	0%	0% (	)%	0%	-	0%	0%	0%	0%	0%	-	0%	0%	)%(	0%	0%	-	0%
Buses	0	3	0	0	3	-	0	4	0	0	4	-	0	0	0	0	0	-	0	0	0	0	0	-	7
% Buses	0%	0.6%	0%	0%	0.6%	-	0%	0.9%	0% (	)%	0.9%	-	0%	0%	0%	0%	0%	-	0%	0%	)%(	0%	0%	-	0.7%
Bicycles on Road	0	10	3	0	13	-	0	4	0	0	4	-	2	1	1	0	4	-	0	6	0	0	6	-	27
% Bicycles on Road	0%	2.0%	7.0%	0%	2.4%	-	0%	0.9%	0% (	)%	0.9%	-	4.3%	100%	5.9%	0%	6.2%	-	0%	85.7%	)%(	0%8	85.7%	-	2.5%
Pedestrians	-	-	-	-	-	0	-	-	-	-	-	38	-	-	-	-	-	14	-	-	-	-	-	11	
% Pedestrians	-	-	-	-	-	-	-	-	-	-	-	52.8%	-	-	-	-	-	100%	-	-	-	-	- 6	61.1%	-
Bicycles on Crosswalk	-	-	-	-	-	0	-	-	-	-	-	34	-	-	-	-	-	0	-	-	-	-	-	7	
% Bicycles on Crosswalk	-	-	-	-	-	-	-	-	-	-		47.2%	-	-	-	-	-	0%	-	-	-	-	- 3	38.9%	-

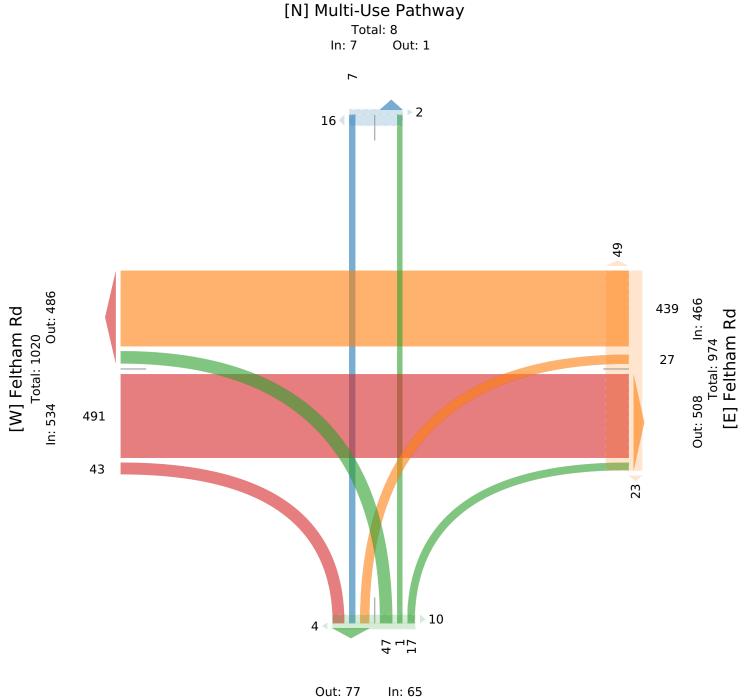
\*Pedestrians and Bicycles on Crosswalk. L: Left, R: Right, T: Thru, U: U-Turn

Thu Mar 7, 2024 PM Peak (4:15 PM - 5:15 PM) All Classes (Motorcycles, Lights, Single-Unit Trucks, Articulated Trucks, Buses, Pedestrians, Bicycles on Road, Bicycles on Crosswalk) All Movements ID: 1165152, Location: 48.476008, -123.327561, Site Code: TIN000470





Provided by: McElhanney Kamloops 970 McMaster Way, 310, Kamloops, BC, V2C 6K2, CA



Out: 77 In: 65 Total: 142 [S] Larchwood Dr